

Kudos

I stole copied some of this information from others

 Portions of this presentation come from presentations created by W3RAR, WY3P, and WB2SMK





POTA History

In the beginning...

ARRL created National Parks On The Air (NPOTA)

- 1 year long special event
- Limited to US National Parks

Some of the participants in NPOTA have become leaders / creators of POTA!

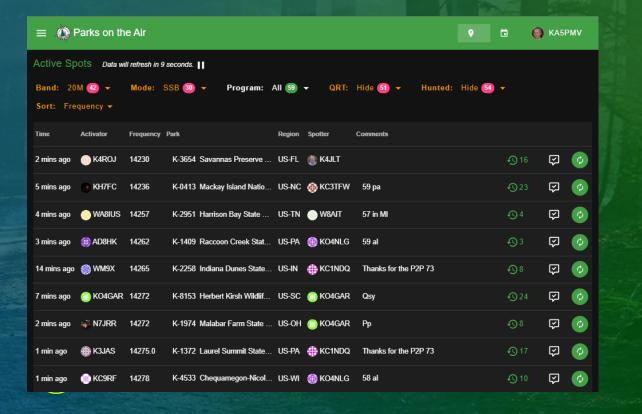
- Ongoing
- Expanded to include designated State and Federal Parks, as well as certain National Historic sites and wildlife management areas.
- POTA is now international!



Hunting

Hunt in your pajamas

- The easiest way to get involved.
 Just make contacts.
- Go to https://pota.app and click on "Spots" to view all current activations





FT-8 & Gridtracker

Grid tracking? Sounds like Big Brother

Gridtracker now shows POTA spots on the map

Before Activating a Park

Take a bath

- Visit https://ParksOnTheAir.com and review the Rules, FAQ, and Guidelines
- Getting Started videos are available there as well.



Maps of Entities Help/Getting Started Login Awards POTA Scheduler POTA Spots Shop

Contact Us Sign Up for POTA!

New to the Rules, FAQ, and Guides elp/Getting Started in the menu above for rules and guides for participating.

Activating a Park

More popular than DX

- Register on the Pota.app website
- Pick a park to activate
- Go to the park with your rig. Reference a checklist so you don't forget anything, make sure batteries are charged and you have all necessary cables.
- Find a location and safely setup your station and antenna.
- Spot yourself on the Pota.app website if you can, if not, call CQ POTA and ask a hunter to do it for you.
- Start making contacts! CQ POTA
- Record your contacts either by paper or electronic
- When finished, review your log, check for errors, then log onto the Pota.app website and upload your log



When working Wildlife
 Management Areas be aware of hunting season

Safety Moment

Don't dress up as a deer or a bear

The Considerate Operator's Frequency Guide

The following frequencies are generally recognized for certain modes or activities (all frequencies are in MHz) during normal conditions. These are not regulations and occasionally a high level of activity, such as during a period of emergency response, DXpedition or contest, may result in stations operating outside these frequency ranges.

Nothing in the rules recognizes a net's, group's or any individual's special privilege to any specific frequency. Section 97.101(b) of the Rules states that "Each station licensee and each control operator must cooperate in selecting transmitting channels and in making the most effective use of the amateur service frequencies. No frequency will be assigned for the exclusive use of any station." No one "owns" a frequency.

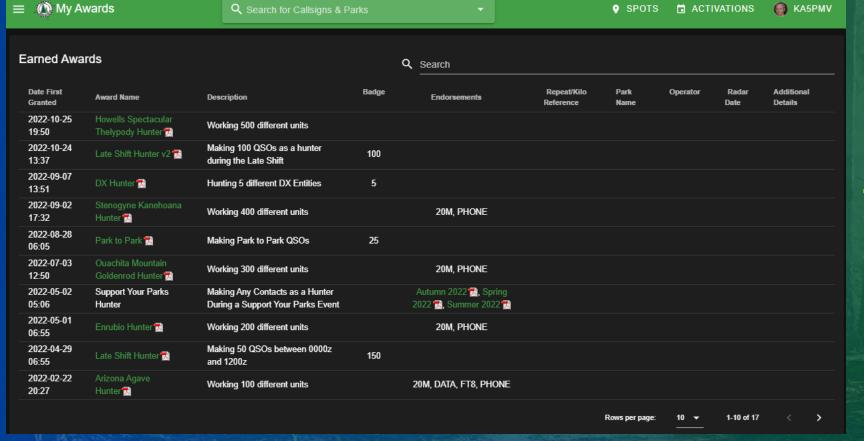
It's good practice — and plain old common sense — for any operator, regardless of mode, to check to see if the frequency is in use prior to engaging operation. If you are there first, other operators should make an effort to protect you from interference to the extent possible, given that 100% interference-free operation is an unrealistic expectation in today's congested bands.

Frequencies	Modes/Activities	Frequencies	Modes/Activities					
1.800-2.000	CW	14.233	D-SSTV					
1.800-1.810	Digital Modes	14.236	Digital Voice					
1.810	CW QRP calling frequency	14.285	QRP SSB calling frequency					
1.843-2.000	SSB, SSTV and other wideband	14.286	AM calling frequency					
1.040-2.000	modes	14.200	Aw calling frequency					
1.910	SSB QRP	18,100-18,105	RTTY/Data					
1.995-2.000	Experimental	18.105-18.110	Automatically controlled data stations					
1.999-2.000	Beacons	18,110	IBP/NCDXF beacons					
Academ Colonia		18.162.5	Digital Voice					
3.500-3.510	CW DX window							
3.560	QRP CW calling frequency	21.060	QRP CW calling frequency					
3.570-3.600	RTTY/Data	21.070-21.110	RTTY/Data					
3.585-3.600	Automatically controlled data stations	21.090-21.100	Automatically controlled data stations					
3.590	RTTY/Data DX	21.150	IBP/NCDXF beacons					
3.790-3.800	DX window	21,340	SSTV					
3.845	SSTV	21.385	QRP SSB calling frequency					
3.885	AM calling frequency	21.000	Grir God canning inequality					
3.985	QRP SSB calling frequency	24.920-24.925	RTTY/Data					
0.303	Grif GOD calling requestcy	24.925-24.930	Automatically controlled data stations					
7.030	QRP CW calling frequency	24.930	IBP/NCDXF beacons					
7.040	RTTY/Data DX	24.550	IDI MODAI DEBCOIS					
7.070-7.125	RTTY/Data	28.060	QRP CW calling frequency					
7.100-7.105	Automatically controlled data stations	28.070-28.120	RTTY/Data					
7.171	SSTV	28.120-28.189	Automatically controlled data stations					
7.173	D-SSTV	28.190-28.225	Beacons					
7.285	QRP SSB calling frequency	28.200	IBP/NCDXF beacons					
7.290	AM calling frequency	28.385	QRP SSB calling frequency					
7.250	Aivi calling frequency	28.680	SSTV					
10.130-10.140	RTTY/Data	29.000-29.200	AM					
10.140-10.150	Automatically controlled data stations	29.300-29.510	Satellite downlinks					
10.140-10.150	Automatically controlled data stations	29.520-29.580						
14.060	ODD CW line for	29.600	Repeater inputs					
14.070-14.095	QRP CW calling frequency RTTY/Data	29.620-29.680	FM simplex Repeater outputs					
	177.777.777	29.020-29.000	nepeater outputs					
14.095-14.0995	Automatically controlled data stations	ADDI handalana	for foreversion above 00 000 MHz					
14.100	IBP/NCDXF beacons	ARRL band plans for frequencies above 28.300 MHz						
14.1005-14.112	Automatically controlled data stations	are shown in The ARRL Repeater Directory and on						
14.230	SSTV	www.arrl.org.						

Be Courteous

Get Off My Lawn!

 Avoid common use frequencies, SSTV, QRP/DX calling frequencies, AM, established nets



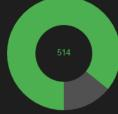
Collect Awards

Yay, another certificate to put on the wall





Next award at 10 unique parks.



Next award at 600 unique parks.

Parks Hunted

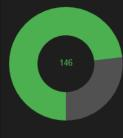


Late Shift Activator Contacts



Next award at 200 late shift QSOs.

Late Shift Hunter Co ntacts



Next award at 200 late shift QSOs.

Park 2 Park



Next award at 50 park-topark QSOs.

Activated US States

AK	AL	AR	ΑZ	CA	со	СТ	DC	DE	FL	GA	Н	IA	ID	IL
IN	KS	KY	LA	MA	MD	ME	MI	MN	МО	MS	MT	NC	ND	NE
NH	NJ	NM	NV	NY	ОН	OK	OR	PA	RI	sc	SD	TN	TX	UΤ
VA	VT	WA	WI	wv	wy									

Activate a park in 50 states (DC is a wildcard) to earn this award.

Hunted US States

AK	AL	AR	ΑZ	CA	со	СТ	DC	DE	FL	GA	н	IA	ID	L
IN	KS	ΚY	LA	MA	MD	ME	MI	MN	МО	MS	MT	NC	ND	NE
NH	NJ	NM	NV	NY	ОН	OK	OR	PA	RI	SC	SD	TN	тх	UΤ
VA	VT	WA	WI	wv	WY									

Hunt a park in 50 states (DC is a wildcard) to earn this award.

Keeping Track

When contacting Haiti is easier than Alaska or Hawaii

Repeat Offender Hunter

Park	Contacts ↓	Next Award
Oregon National Historic Trail (K-4576)	12	12 / 20
Appalachian Trail National Scenic Trail (K-4556)	9	9 / 20
Old Spanish National Historic Trail (K-4575)	8	8 / 20
Red Top Mountain State Park (K-2194)	7	7 / 20
Martial Cottle Park State Recreation Area (K-3473)	6	6 / 20
Henry Cowell Redwoods State Park (K-1160)	6	6 / 20
Trail of Tears National Historic Trail (K-3791)	6	6 / 20
Don Edwards San Francisco Bay National Wildlife Refuge (K- 0189)	5	5 / 20
Fellsmere Water Management Area State Conservation Area (K-8347)	5	5 / 20
Glengarry Landing National Historic Site (VE-1657)	5	5 / 20
Rows per page: 10 ▼	1-10 of 13	< >

Hunt a park 20 times to earn a repeat offender award. Higher level awards are earned every 20 contacts

Repeat Offender and other awards

After 3 strikes am I banned from the park?




Operating

- Be aware of your surroundings
- Be comfortable
- Bring drinks/refreshments
- Bug Repellant
- Safety Kit
- Necessary Tools

My Rig

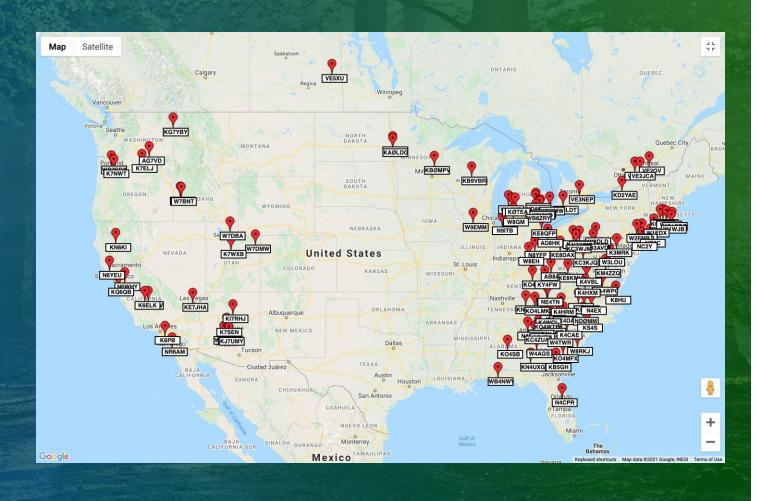






QSO Map

- HamRS (Switch to QRZ)
- QSOMap.org



Evolve III Meastro Laptop

- Is it fast? No
- Is it fast enough? Yes
- Logging
- FT8
- \$60 through Microcenter
 Still there as of 11/3/2022
- Comes with Win10, Not Win11 compatible
- 12 VOLTS!!!





